Amendment History

Amendment Date	Section/Page	Description of Changes
October 12, 2004		
April 10, 2007		
June 10, 2008		
April 10, 2012	Re-formatted document	Taken from PDF of 2008 Release
	Section III Purpose Page 2	Added wording that adds Appendix B, Building Design Guidelines.
	Section VIII General Standards Page 15	Added Building Height per previous board approval.
	Section VIII General Standards Page 16	Added Multi Building Development per previous board approval.
	Section XII Revocation Planning Board Approval	Changed from 4 years to 1 year per previous Board approval.
	Appendix A Checklist Page 21-22	Re-formatted to allow future changes.
	Appendix B Building Design Guidelines	Added to Site Plan Review per previous board approval.
October 6, 2012	Section VIII General Standards Page 12, 13	Illumination requirements updated.
September 10, 2013	Section VI, Page 4 added bullet C, Amended to Existing Approved Site Plan	Defined the process for amending previously approved site plans.
May 8, 2018	Section VIII, Page 14 J. Street Access/Traffic Pattern	New Road Construction must follow Complete Streets Policy.
	Section XII, Page 17 Revocation of Planning Board Approval	Change wording in first paragraph to an approved site plan application may be revokedapproval of a site plan is good for one year.
May 10, 2019	Section VIII General Standards Page 17	Non-Residential Solar Facilities

Page/Revision

1	2	3	4	5	6	7	8	9											2 0											3
1	1	1	2	1	1	1	1	1	1	1	2	2	1	1	1	1	1	1	1	1	1	1	1	1	1	1	1	1	1	1

Table of Contents

Section I	Authority Page 1
Section II	Effective Date Page 1
Section III	Purpose Page 2
Section IV	Scope of ViewPage 3
Section V	DefinitionsPage 3
Section VI	ProceduresPage 4
Section VII	Submission Requirements
	A. Completed Application Page 5
	B. Plat Submission Items Pages 5-6
	C. Other Page 7
	D. As Build Plans Page 7
Section VII	General Standard
	A. Design Development Page 8
	B. Undeveloped Open Space Standards Page 8
	C. Screening Page 8
	D. Parking Lot Landscaping StandardsPage 9
	E. Off-street Parking and Loading Requirements Page 10
	F. Pedestrian Safety Page 10
	G. Storm Water Management and Erosion Control Page 10
	H. Wetlands and Surface Water Page 11
	I. Illumination Pages 12-13
	J. Street Access/Traffic Pattern Page 14
	K. Water Supply and Sewage Disposal Systems Page 14
	L. Special Flood Hazard Areas Page 14
	M. Fire Protection Page 14
	N. Underground Fuel Storage Tanks Page 15
	O. Pollution Control
	P. Protection of Natural and Historic Places Page 15

	Q. Handicap Access Page	15
	R. Underground Utilities Page	15
	S. Building Height Page	15
	T. Multi-Building Development Page	16
	U. Non-Residential Solar Facilities Page	17
Section IX	Guidelines for Septage and Sludge Management	18
Section X	Developments Having Regional Impact Page	19
Section XI	Performance Guarantee	19
Section XII	Revocation of Planning Board Approval Page	19
Section XIII	Administration and Enforcement	20
Section XIV	Waivers Page	20
Section XV	Penalties and Fines Page	20
Section XVI	Validity Page	20
Section XVII	Amendments Page	20
Appendix A	Site Plan Review Checklist / Waiver Form Page	s 21-22
Appendix B	Building Design Guidelines Page	s 22-31

Section I Authority

Pursuant to the authority vested in the Town of Walpole Planning Board voted on at the March 30, 1982 Town Meeting in accordance with provisions of Chapter 26: Sections 19-1 New Hampshire Revised Statutes Annotated, 1955, as amended, the Town of Walpole Planning Board adopts the following regulations governing the review of Site Plans for non-residential development, the value of which exceeds \$10,000, and multi-family development in excess of two (2) units, whether or not such development includes a subdivision or re-subdivision of the site. These regulations shall be entitled "Site Plan Review Regulations, Town of Walpole, New Hampshire".

Section II Effective Date

These regulations and any amendments thereto shall take effect upon their adoption, and all other Site Plan Review Regulations, or part thereof inconsistent therewith, are hereby repealed. Amendments are adopted in accordance with the provisions of 674:43 and 44, New Hampshire Revised Statutes Annotated, as amended and RSA 674:35-42 filing requirements with the Town of Walpole Town Clerk.

Amendments adopted:

October 12, 2004 following Public Hearing held: October 12, 2004 filed with Town Clerk: October 26, 2004.

Section III Purpose

The purpose of the Site Plan Review procedure is to protect the public health, safety, and welfare; to promote balanced growth; to promote the timing of development; to prevent premature and uncoordinated development of land without the adequate provision of public services and facilities; to ensure sound site utilization; to avoid development which may result in negative environmental impacts; and to guide the character of development.

The Site Plan Review procedure in no way relieves the developer, his/her agent, or individual from compliance with the Zoning Ordinance, Subdivision Regulations, or any other ordinance which pertains to the proposed development. No Site Plan will be approved until it complies in all respects to any and all pertinent ordinances and regulations.

Further, the purpose of Site Plan Review is to provide for the safe and attractive development of land for non-residential and multi-family residential purposes; of the change or expansion of use of the site for same through a review and analysis of the location, design and functions of existing and proposed structures and topographical and landscaping feature of the site, and of the interaction of such structure and features with neighboring lots, Town highways and sidewalks and with the community as a whole. Site Plan Review is intended to assure compliance with all of the provisions of RSA 674:44 Site Plan Regulations, Section II, New Hampshire Revised Statutes Annotated, as amended.

The Site Plan Review shall ensure that there is sufficient capacity on the part of schools, emergency service, water supply and distribution systems, sewage and solid waste disposal systems, drainage, roads, and other community services to support the proposed project; provide for adequate snow storage and removal; provide adequate fire protection, including access for emergency vehicles and water supply for fire suppression; ensure access for the handicapped to parking areas and building; provide safe pedestrian and bicycle access; correct illegal, hazardous, unsightly, or nuisance conditions; protect the natural landscape as much as possible by minimizing tree and soil removal; protect the historic nature, the economic and aesthetic interests of the entire Town, as well as properties adjacent to a proposed development and of the community to assure that a development shall not be detrimental to the values of land or property in the surrounding neighborhood or have a negative impact upon the Town's property; provide aesthetically pleasing and compatible design of building and facilities with as much open natural or landscaped areas as possible; and ensure that projects are completed in a timely manner. To assist applicants in meeting these requirements see attachment "B", Walpole Design Guidelines.

Section IV Scope of Review

Whenever any development or change or expansion of use of a site is proposed or whenever any changes are proposed that differ from an existing site plan as previously approved by the Planning Board; before any construction, land clearing, building development or change is begun and before any permit for the erection of any building or authorization for development on such site shall be granted the owner of the property or his authorized agent shall apply for and secure from the Planning Board approval of such proposed site development in accordance with procedures outlined in this regulation.

The Planning Board shall have the responsibility for making the final decision as to the necessity of Site Plan Review. Where there is any doubt as to whether or not a project requires Site Plan Review, the affected party should request a determination from the Board. In an effort to clarify what constitutes a change of use of sufficient magnitude or impact to trigger Planning Board action, the following guidelines will be observed:

- 1. If the proposal involves new construction of non-residential or multi-family development.
- 2. If the proposal involves a change of use category, e.g., from residential to commercial or from single family to multi-family or change of use within the same category.
- 3. If the proposal involves external modifications or construction including parking lots (except for single family or duplex housing).
- 4. If the proposal involves expansion of a building or intensification of use that would result in a change in traffic volume or patterns in the area, noise, parking, lighting, etc.
- 5. If the proposal involves a property that has never received Site Plan Review from the Planning Board for previous non-residential or multi-family use.

Activities not subject to Site Plan Review

- 1. Proposals that involve no change in use or level of activity.
- 2. Internal building modifications to a non-residential use that does not affect the scale or impact of the existing use.
- 3. A re-use of a premise for which a Site Plan Review has already been conducted, provided the new use is not different in type or impact.
- 4. Any non-residential development, the value of which does not exceed \$10,000.00

Section V Definitions

The definitions contained in the Walpole Zoning Ordinance and the Subdivision Regulations shall apply to these Site Plan Review Regulations.

Section VI Procedures

A. Standard Review

Site Plan Review shall be conducted in accordance with the procedural requirements contained in Subdivision Regulations, Section III, Procedure, for Review of final plats including the notice to abutters and a public hearing. The cost of notifying abutters will be borne by the developer.

If the Site Plan meets the evaluation criteria and is approved by the Planning Board, then the applicant may apply for a building permit. No building permit will be issued until approval of the Site Plan by the Planning Board is granted. Applicant will be notified by certified mail of approval or disapproval of the Site Plan.

B. Expedited Review

The Planning Board may provide for an expedited review of minor site plans. Criteria the Planning Board will use to determine whether an application qualifies as a minor site plan include, but are not limited to, the following:

- 1. When there is no new construction.
- 2. When new construction is no greater than 2,500 square feet in area.
- 3. When site impacts are not expected to be significant, in terms of traffic, noise, parking, lighting, etc.

Under the expedited review procedure, the Board may waive certain submission requirements, such as the need to have an engineered plan. All requested and granted waiver(s) must be put in writing and included as part of the application.

Section VII Submission Requirements

A completed application shall consist of the following items unless a written request for waiver(s) is granted by the Planning Board. A written request for waiver(s) must be included with the application, see Appendix A, Site Plan Review Checklist.

A. A completed application form properly filled out, accompanied by:

- -Names and addresses of all abutters, taken from the town records not more than five (5) days before the day of filing;
- -Names, addresses and seal of all persons preparing the plat, as applicable;
- -Names and addresses of all holders of conservation, preservation or agricultural preservation restrictions;
- -Payment to cover filing and notification fees;
- -Four (4) paper copies of the Site Plan, prepared according to the standards of the NH Land Surveyors Association, as follows:
 - Plats shall be at an appropriate scale between 1"=20' and 1"=400'.
 - The outside dimensions of the plat shall be 81/2" X 11", 11' X 17", 17" X 22", or 22' X 34", or as may be otherwise specified by the Board.
 - All plats shall have a minimum ½" margin on all sides.
 - All title blocks should be located in the lower right hand corner and shall indicate:
 - type of survey
 - owner of record
 - title of plan
 - name of the town(s)
 - tax map and lot number and zoning designations(s)
 - plan date and revision dates
 - signature(s) line for Planning Board approval and possible conditions
 - a letter of authorization from the owner, if the applicant is not the owner.

B. Plat Submission Items- Unless specifically waived by the Planning Board, all Site Plan Review Applications shall include the following information: (refer to Section VIII for General Standards)

- Name of project or identifying title; names and addresses of owners of record; and tax map, lot numbers and zoning district(s).
- North Arrow, date of the plat, scale appropriate to the scope of the development; name and address of person preparing the plat, signature block for Planning Board approval.
- Vicinity sketch at an appropriate scale showing the location of the site in relation to the existing public streets and zoning district(s).
- Physical features and uses of abutting land within 200 feet of the site.
- Boundary lines, their source, approximate dimensions and bearings, and the lot area in acres and square feet.
- The shape, size, height, locations and use of existing and proposed structures located on the site and those existing within 200 feet of the site.
- Location, name and widths of any existing and proposed roads on the property and those existing within 200 feet of the site. New roads shall be constructed in accordance with provisions contained in the Walpole Subdivision Regulations.
- Final road profiles, center line stationing and cross sections.

Section VII (B) continued

- Location of existing and proposed sidewalks and driveways, with indications of direction of travel for any which are one-way. Both vehicular and pedestrian circulation shall be shown.
- Identification of access to the site, sight distance at the access point(s), curb cuts and proposed changes (if any) to existing streets and copy of any driveway permit(s).
- Location, dimensions and total number of parking spaces, loading spaces and other similar facilities associated with the use.
- A landscape plan, describing the number, location, types and size of all existing and proposed landscaping and screening.
- The location, type and nature of all existing and proposed exterior lighting.
- The location, type and design of existing and proposed signs and other advertising or instructional devices as allowed in the Walpole Zoning Ordinance.
- The size and location of all public service connections, gas, power, telephone, cable, and fire alarm, (overhead or under ground).
- Water courses, ponds, standing water, rock ledges, stone walls; existing and proposed foliage lines; open space to be preserved; and any other man-made or natural feature.
- The size and location of all existing and proposed water mains, sewers, culverts, proposed connections or alternative means of providing water supply and disposal of sewage and surface drainage.
- The location and distance to any fire hydrants and/or fire ponds.
- Existing and proposed topographic contours based upon the USGS topographical data, with spot elevations where necessary.
- Soils and wetland(s) delineation.
- Location of percolation tests and test results; certification of Town official witnessing the tests; and outline of 4,000 square foot septic area with any applicable setback lines.
- Location of existing and proposed well, with 75-foot radius on its own lot.
- Copy of certifications by a licensed septic designer that an existing system is adequate to meet the needs of the proposed use.
- Location of any existing or proposed easements, deed restrictions, covenants.
- Base flood elevations and flood hazard areas, based on available FEMA maps.
- Location of existing or proposed underground fuel storage tanks with NH Dept. of Environmental Services permits and approvals.
- The location, type and design of all buildings including an elevation view or photograph indicating their height, width and surface treatment.
- Plan for timber/earth excavation in accordance with RSA-79 and RSA 155-E and the Walpole Regulations concerning Earth Excavations, respectively. A copy of the Form PA-7 (Notice of Intent to Cut) or PA-38 (Notice of Intent to Excavate) and excavation permit is required to be submitted with a Site Plan Application as required by RSA 79:10, RSA 72:B:8, and/or the Walpole Regulation Concerning Earth Excavations.

C. Other

- Plan for Stormwater Management and Erosion Control, if applicable (See Section VIII General Standards F.)
- State subdivision approval for septic systems; septic design approval where applicable; or certification by septic designer of adequacy of existing system.
- Alteration of Terrain Permit from NH Dept. of Environmental Services.
- State/Town driveway permit, as applicable.
- Report from the Fire Chief, Police Chief, and/or Town Conservation Commission.
- Approval for municipal water/sewer connections.
- Any deed restrictions and all deeds covering land to be used for public purposes, easements and right-of-way property to remain in private ownership and rights of drainage across private property, submitted in a form satisfactory to the Board's counsel.
- Any other State and /or Federal permits as applicable.
- Any impact analysis study may be required, which takes into account the following items to the extent the Board deems applicable:
 - Demographic Description
 - Community Facility Impacts
 - Environmental Impacts
 - Traffic Impacts
 - Noise Impacts
- Soils and Wetland(s) Impacts
- Any additional reports or studies deemed necessary by the Planning Board to make an informed decision.
- Costs of additional analysis, reports or studies shall be borne by the applicant.

Should the Board determine that some or all of the above described information is to be required, the applicant will be notified in writing within ten (10) days of the meeting at which the determination was made.

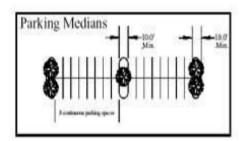
D. "As Built Plans"


Supplemental information may be required by the Board to update the final plat to reflect "as built" conditions and details. The plan shall show any easements and dedicated roadways. A security bond may be required to guarantee performance of the applicant's obligations as described in Section XI Performance Guarantees of these regulations.

Section VIII General Standards

- A. Design of development: Shall fit the existing natural and manmade environments with the least stress:
 - Site preparation is to be conducted with minimal disturbance to existing vegetation. Stripped topsoil is to be piled and reused on the site where needed. A minimum of 4 inches of topsoil is to be placed on the disturbed area. The site shall be adequately landscaped, as delineated in the landscape plan.
 - Each development shall employ sufficient use of landscaping to enhance the appearance of that development and to effect a blend with adjacent areas so that the visual character of the community is preserved. Landscape treatment shall consist of natural, undisturbed vegetation or features, or newly installed ground cover, shrubs, or trees where appropriate.
 - -Grading and filling must be conducted to minimize the alteration of surface and subsurface drainage to, toward or across abutting properties, unless the written consent of the abutting landowner is obtained.
- **B. Undeveloped Open Space Standards:** No less than thirty (30%) of the entire lot to be developed shall be retained as "undeveloped" open space, unencumbered by buildings, parking lots, accessory structures, other impervious surfaces or other manmade improvements except those improvements that protect natural features and/or support undeveloped open space that can be used for lawns, gardens, landscaping, and human recreation. Said undeveloped open space may include setback areas as defined in the Walpole Zoning Ordinance. (amended 4/10/07)
- **C. Screening:** Appropriate screening/buffers are to be maintained or installed to provide privacy and noise reduction to residential areas within 200 feet abutting non-residential sites:
 - Buffer strips (10 feet minimum-distance largely dependent upon the density of development in the area) must be maintained between proposed use and residential uses. Buffer strip between non-residential and residential uses must contain vegetation that will screen non-residential uses from sight of the residential uses during winter months.
 - -Storage areas must be fenced or screened from on-site or adjoining parking and neighboring properties.
 - Litter (garbage) collection areas must be screened.
 - The use of either fencing or hedges is permitted.

- **D. Parking Lot Landscaping Standards:** Well executed parking lot landscaping can provide many benefits, including mitigation of environmental complications created by large expansions of paved areas, storm water mitigation, visual screening of automobiles, summer shading of paved areas, wind buffering, pedestrian walkways, and separation from vehicular travel ways. All parking lots shall employ the following landscaping performance standards:
- Parking Lot Medians: Landscaped median areas shall be designed to accept and retain storm water infiltration. This can be accomplished by using porous curbing, wheel stops or other elements to permit free flow of water. The intrusion of vehicles into medians should be prevented. The landscape median shall also include other planting and landscape features that will increase the attractiveness of the site and be designed to provide a safe haven for pedestrians if needed. Medians shall be incorporated into parking lot designs according to the following standards:
 - -A minimum of ten (10) percent of the interior of parking lots shall be set aside for landscaping areas exclusive of paved pedestrian areas;
 - -The landscaped area shall be calculated at ten (10) percent of all paved drives, parking areas, and drive islands;
 - -Each landscape island shall contain at least one (1) shade tree:
 - One shade tree per forty (40) feet of parking shall be installed in landscape medians. Please see graphic below.
- A minimum of two (2) shade trees per 1,600 square feet of paved area (or every 5 parking spaces) shall be provided.
- One shrub per two hundred (200) square feet of parking paved area (or 1.6 shrubs per parking space) shall be provided. Perennial plantings may be used in place of shrubs.
- A maximum of eight (8) contiguous parking spaces shall be permitted. A minimum ten (10) foot wide landscape island shall be provided between each area of contiguous parking spaces and shall be incorporated into each parking design. Please see graphic below.





Parking lot screening

- Parking Lot Perimeter: The parking perimeter is defined as that area directly adjacent to the parking area. A landscape screening of parking areas from all abutting streets and properties shall be provided to increase the attractiveness of the parking area, to provide shade and to provide visual buffering.

Exceptions may be made by the Planning Board to foster connectivity between adjacent, off-street parking areas. Perimeter landscaping shall contain the following elements:

- -Drought and salt tolerant shade trees, at least 12 feet high at 2-1/2" to 3" caliper at time of planting;
- -Shrubs 2-21/2 to 3 feet high at time of planting. Perennial plantings may be used in place of shrubs. Buffer requirements can be combined with perimeter landscaping requirements when the areas overlap.

E. Off-street Parking and Loading Requirements:

- Sufficient off-street parking must be provided for the anticipated use to accommodate both employees and customers so that no parking is forced onto public streets.
- Sufficient off-street loading and/or unloading space must be provided, including off-street areas for maneuvering of anticipated trucks or other vehicles. Maneuvers for parking and /or loading or unloading must not take place from a public street.
- Access, parking and loading areas are to be constructed so as to minimize dust, erosion, and runoff conditions that would have a detrimental effect on abutting or neighboring properties.
- Permeable pavement may be used which might reduce the need for installation of drainage facilities to accommodate runoff; however, the Board may require that access, parking and loading areas be conventionally paved, if deemed appropriate.
- In site plans of more than one (1) use, the aggregate number of parking spaces shall be apportioned based on the various uses, with respective areas designated on the plan.
- **F. Pedestrian Safety:** Sidewalks shall be provided for pedestrian traffic to provide connection between the main entrances of business, housing or industrial establishments and parking areas. In the event that pedestrian shoppers or employees are reasonably anticipated, provision shall be made for sidewalks running from the street line to the establishments. All such sidewalks shall be at least six (6) inches above grade and protected by curbing.

G. Storm Water Management and Erosion Control:

- The applicant shall submit a storm water management and erosion control plan when one or more of the following conditions are proposed:
 - A cumulative disturbed area exceeding 20,000 square feet.
 - Construction of a street or road.
 - The disturbance of critical areas- such as steep slopes, wetlands, floodplains.
 - Standard agricultural and silvicultural practices are exempt from these provisions
 - All storm water management and erosion control measures in the plan shall adhere to the "Erosion and Sediment Control Design Handbook for Developing Areas of New Hampshire", published by the Rockingham County Conservation District, and the "Model Storm Water Management and Erosion Control Regulation", published by the NH Association of Conservation Districts, Water Quality Committee.
- The applicant shall bear final responsibility for the installation, construction, and disposition of all storm water and erosion control measures required by the Planning Board. Site development shall not begin before the plan is approved.

- **H. Wetlands and Surface Water Delineation:** Information on wetlands and surface waters shall be provided on the plan with identification and delineation of the resources in accordance with the definitions and standards specified as follows:
 - -Wetlands are to be identified and delineated according to Corps of Engineers Wetlands Delineation Manual, Technical Report Y-87-1, Environmental Laboratory, Dept of the Army, 1987; Field Indicators for Identifying Hydric Soils in New England, Version 2, New England Interstate Water Pollution Control Commission, 1998 and Chapters Wt. 100-800 of the NH Code of Administrative Rules, April 21, 1997.
 - Surface Waters are to be identified and delineated in accordance with RSA 485-A:2, XIV,NH Water Pollution and Waste Disposal and NH Code of Administrative Rules pursuant to 485-A.
 - -In addition, a copy of the Site Plan Map shall be submitted to the Walpole Conservation Commission at the time of application.

A written statement shall be included on the subdivision or site plan, certified by the stamp of the Certified Wetland Scientist (CWD) or Permitted Septic Designer (PSD), that all wetlands and surface waters on-site have been delineated in accordance with the standards specified above. Additional soil and/or wetland data may be required based on the type of proposal. If a project proposed for subdivision or site plan review is served by public water and sewer, no additional soil data needs to be submitted for the purpose of determining suitability of the site for subsurface wastewater disposal systems.

- **I. Illumination:** Outdoor lighting shall not glare on abutting properties or on public highways or streets. Outdoor lighting is restricted to that which is necessary for advertising and security of the property.
- Exterior Lighting Standards: The Planning Board shall review and approve the lighting design as part of the site plan process for new development and redevelopment proposals. The purpose is to balance the goals of the Master Plan to maintain a small village, rural atmosphere, with the need to provide for the safe movement of vehicles and people in all districts; to avoid excessive lighting in order to promote the country and rural atmosphere of the surrounding area and communities; to regulate the type of light fixtures, lamps and standards; to create a safe environment during hours of darkness; to assure that exterior lights shall be shielded so that they do not cast direct light beyond the property line; to regulate the spill-over of light and glare on operators of motor vehicles, pedestrians, and land uses near light sources. With respect to motor vehicles in particular, safety considerations form the basis of the regulations contained herein. Exterior lighting shall be designed to coordinate with the building architecture and landscaping and should contribute to the character of the property, neighborhood, and street.
- -External illumination should be used on signs advertising goods or services offered on the premises.
- -Outdoor lighting is restricted to that which is necessary for advertising, safety and security of the development.
- Fixtures should be mounted to provide surface illumination.
- -Public spaces and sidewalks shall provide a minimum average of one (1) foot-candle of light at ground level.
- -Where practical, exterior lighting installations shall include timers, dimmers, motion sensors, or photocell controllers that turn the lights off during daylight hours or hours when lighting is not needed, to reduce overall energy consumption and eliminate unneeded lighting.
- Exterior lighting installations shall be designed to avoid harsh contrast in lighting levels.

1. Control of Glare

- Lighting fixtures shall be positioned to prevent undesirable incidental illumination of abutting properties, the street, and the nighttime sky. Glare, directions, and light level should be considered in design of illumination plans.
- Security, parking lot, and sign lighting shall be shielded or otherwise designed to ensure the light is directed downward.
- To prevent light pollution and impacts on abutting properties, the total cutoff of light should occur within the property lines of the parcel to be developed.
- Site lighting trespass onto adjacent residential uses or zoning districts shall be minimized.
- Site lighting shall minimize light spill into the dark night sky.

2. Maintenance

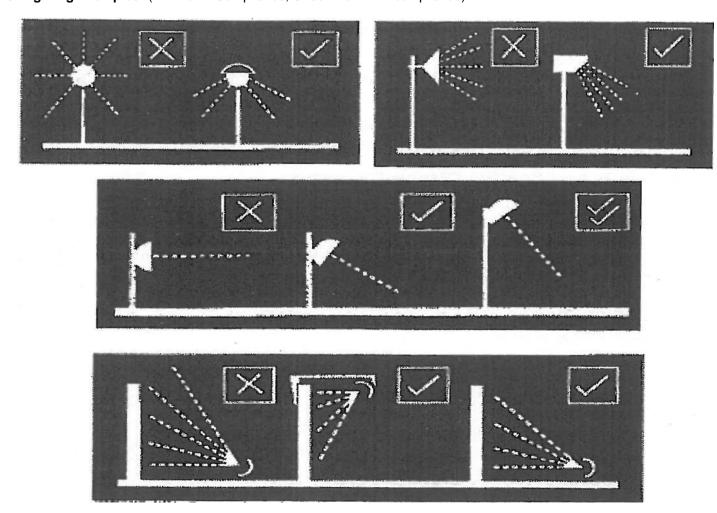
- -Fixtures and lighting systems used for safety and security shall be in good working order and shall be maintained in a manner that serves the original design intent of the system.
- -Vegetation and landscaping shall be maintained in a manner that does not obstruct security lighting and minimizes possible entrapment spaces.

- **3. Exterior Lighting Plan Requirements:** Whenever outside lighting is proposed in a site plan review, it shall be accompanied by a lighting plan that shall show:
 - The location and type of any outdoor lighting luminaries, including the height of the luminaries.
 - The type of lamp such as: metal halide, compact florescent, etc.
 - A photometric plan showing the intensity of illumination at ground level, expressed in foot candles, and documenting that the cut-off point for each fixture shall not spill onto any street or abutting lot using the proposed luminaries.
- **4. Façade Lighting:** Building façades may be illuminated with soft lighting of low intensity that does not draw inordinate attention to the building. The light source for the building façade illumination shall be concealed.

Building entrances may be illuminated using recessed lighting in overhangs and soffits, or by the use of spotlighting focused on the building entrances with the light source concealed (e.g. in landscaped areas).

Direct lighting of limited exterior building areas is permitted when necessary for security purposes.

5. Lighting Examples: (X = Not in Compliance; Check mark = In compliance):



J. Street Access/Traffic Pattern: Access to public streets will meet the requirements of the NH Department of Transportation and/or the Town of Walpole.

Any new road constructions shall conform to the road standards as specified in the Walpole Subdivision Regulations.

The internal traffic pattern will accommodate the proposed use, as well as providing easy, unimpeded access for emergency vehicles.

New road construction is consistent with the stated guidelines of Walpole's Complete Streets Policy; that our streets be "safe, convenient, and accessible to a wide variety of users and modes of transportation."

K. Water Supply and Sewage Disposal Systems: Must be sized to adequately meet the needs of the proposed use under the regulations of the NH Department of Environmental Services and/or the Town of Walpole regulations.

It shall be the responsibility of the applicant to provide adequate information to prove that the area of the lot is adequate to permit the installation and operation of an individual sewerage disposal system, and that existing systems are adequate to serve the needs of the proposed development. The developer shall be required to provide the necessary percolation tests and submit such tests together with the proposed plan to the State of New Hampshire Dept. of Environmental Services for its consideration and approval. Such approval must be obtained before Site Plan approval can be granted.

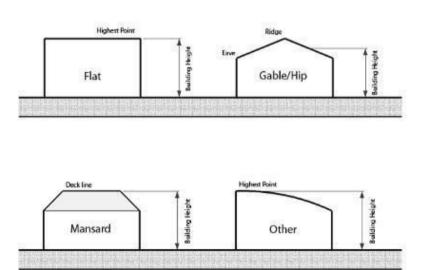
L. Special Flood Hazard Areas

- 1. The Planning Board shall review the proposed development to assure that all necessary permits have been received from those governmental agencies from which approval is required by Federal or State law, including Section 404 of the Federal Water Pollution Control Act Amendments of 1972, 33 U.S.C. 1334.
- 2. The Board shall require that all subdivision proposals and other proposed new developments greater than 50 lots or 5 acres, whichever is the lesser, include within such proposals base flood elevation data.
- 3. Sufficient evidence (construction drawings, grading and land treatment plans) shall be submitted so as to allow determination that:
 - All such proposals are consistent with the need to minimize flood damage.
 - All public utilities and facilities, such as sewer, gas, electrical, and water systems are located and constricted to minimize or eliminate flood damage.
 - Adequate drainage is provided so as to reduce exposure to flood hazards.
- **M. Fire Protection:** Applicants for Site Plan Review shall be required to address water supply needs for fire protection.

The Fire Chief shall review all proposals to determine whether or not water supply should be addressed for that particular proposal; if so, the following requirements apply:

- 1. The Fire Chief shall complete an inspection of the proposed site to evaluate the availability of existing water supply in the area.
- 2. The Fire Chief shall implement all applicable provisions of the National Fire Prevention Association's Standard on Water Supplies for Suburban and Rural Fire Fighting.
- 3. The Fire Chief shall determine the type, location and spacing of any water supply such as fire ponds, cisterns, etc.

- 4. Following the inspection and evaluation, the Fire Chief will submit his findings in writing to the Planning Board.
- 5. All proposed developments, whether including the provision of hydrants or other water supply facilities, shall be accessible to fire fighting and other emergency equipment.
- **N. Underground Fuel Storage Tanks**: Shall comply with the standards of the NH Dept. of Environmental Services, as set forth in Part Env-WS411, NH Code of Administrative Rules.
- **O. Pollution Control:** To avoid undesirable and preventable elements of pollution such as noise, smoke, soot, particulate, odor or any other discharges into the environment which might prove harmful or nuisance to persons, structures, groundwater, or adjacent properties is that the applicant will employ the best standards and technology economically available at the time.
- P. Protection of Natural and Historic Features: All significant natural and historic features on the site, such as large or unusual trees, natural stone outcroppings, stone walls, etc. shall be shown on the plan. Board approval shall be obtained before removal of such features.
- Q. Handicap Access: Where required by law, all buildings shall have access for handicapped persons.
- **R. Underground Utilities:** Where appropriate, installation of any new utilities and/or transmission lines shall be buried underground.
- S. Building Height: The vertical distance from the mean finished grade of the ground adjoining the building to the highest point on the roof for flat or shed roofs, to the deck line for mansard roof, and to the mean height between eaves and ridges for gable, hip and gambrel roofs shall not exceed 35 feet or 3 stories whichever is less. Not included are spires, cupolas, TV antennae, or other part of structures which do not include potentially habitable floor space provided that the combined height does not exceed fifty (50) feet.



T. Multi-Building Developments: More than one building where goods are sold, or services are rendered may be included on one lot of record, provided that all buildings abide by setback, parking, open space, building size and all other provisions and requirements set forth in the Town's zoning and site plan review regulations. Developers should review the Town's zoning and site plan review regulations prior to submission of an application.

1. Permitted Uses

Any mix of commercial or professional use is permitted in a multi-building development.

Other uses may be granted by special exception at the sole discretion of Zoning Board of Adjustment.

2. Additional Requirements

A. Site Plan

At the time of application, a developer must present a comprehensive site plan that shows the integration of multiple buildings on the lot. The Board recognizes that a developer may initially build one building, then add additional buildings over time, and that the plan submitted at the time of application may need to be updated and re-submitted.

The plan should clearly represent, but not be limited to, the following:

- a. The architectural style of buildings.
- b. The placement of buildings and intended use.
- c. The interconnection of buildings (example: roads and walkways).
- d. Landscaping.
- e. Lighting.

B. Building Placement

In addition to fulfilling the requirements of Section VIII - M, Fire Protection, the Fire Chief or his/her Designee will advise the Board with regards to issues of life safety and fire protection as they pertain to the placement of buildings on the lot.

- U. Non-Residential Solar Facilities: All non-residential solar energy installations whose value exceeds \$10,000 shall undergo a site plan review by the Planning Board prior to construction, installation or modification as provided in this section. All installations shall conform to the goals and objectives identified in Walpole's Master Plan.
 - **1. Required Documents:** In addition to the submission requirements in the Planning Board's Site Plan Review Regulations, the applicant shall provide the following documents:
 - 1.1 Plans and drawings of the solar installation signed and stamped by a Professional Engineer licensed to practice in New Hampshire showing the proposed layout of the system.
 - 1.2 For ground-mounted solar collection system with solar land coverage greater than 5 acres, an operation and maintenance plan including measures for maintaining safe access and general procedures of operating and maintaining the installation.
 - 1.3 Copy of approved permits awarded to the applicant by the electrical utilities associated with the project.
 - 1.4 Statement that the solar energy system will be installed in compliance with manufacturers specifications.
 - 1.5 Statement that the owner/operator will construct and operate each solar energy system in compliance with all applicable local, State and Federal codes, laws, orders, regulations and rules.

2. Decommissioning or Abandonment

- 2.1 <u>Removal Requirements</u>: Any non-residential solar installation that has reached the end of its useful life or has been abandoned shall be removed. The owner/operator shall physically remove the installation within one hundred fifty (150) days after the date of discontinued operations. The owner/operator shall notify the Planning Board by certified mail of the proposed date of discontinued operations and plans for removal.
- 2.2 <u>Decommissioning</u>: Decommissioning shall consist of:
 - 2.2.1 Physical removal of the solar arrays, structures, equipment, security barriers and electrical transmission lines from the site.
 - 2.2.2 Stabilization or re-vegetation of the site as necessary to minimize erosion. The Planning Board may allow the owner/operator to leave landscaping or below-grade foundations in order to minimize erosion and disruption of vegetation.
- 2.3 <u>Abandonment</u>: Absent notice of a proposed date of decommissioning or written notice of extenuating circumstances, the non-residential solar facility shall be considered abandoned when it fails to operate for more than one year without the written consent of the Planning Board. The owner/operator shall remove an abandoned installation within one hundred fifty (150) days of abandonment or proposed date of decommissioning.
- 2.4 To assure that such removal takes place, a performance guarantee shall be provided in a form that is acceptable to the Planning Board, equal to the estimated cost of removal of the approved facilities.

Section IX Guidelines for Septage and Sludge Management

- **Purpose:** The purpose of this section is to establish guidelines for any person applying to the Planning Board for a permit to store or apply septage or sludge in the Town of Walpole.
- Applicability of State Rules: Any such application is subject to the State of New Hampshire Rules for the Management of Septage and Sludge (Env-Ws 800, NH Department of Environmental Services, March 1996).

These rules, hereinafter referred to as the DES rules, are hereby adopted by reference. A copy of said rules is on file at the Walpole Town Hall for anyone wishing to review them.

- Application and Notification: The Planning Board shall hold a public hearing on the application in accordance with Section III of the Town of Walpole Subdivision Regulations. In addition, the applicant is subject to a public hearing held by DES; whenever practicable, the Planning Board and the DES hearings shall be held jointly.
- Written Approval: No applicant shall take delivery of any septage or sludge until such time as DES approval has been demonstrated and Planning Board approval has been granted in writing.
- **Minimum Standards:** The proposed operation shall comply with the minimum operating standards for land application, as specified in the DES Rules, Env-Ws 806.08.
- Site Plan Requirements: The applicant shall submit copies of all materials supplied to the DES as part of that application, i.e.:
 - The Application
 - The Site Plan
 - The Management Plan

The Planning Board will review these materials and determine whether additional information is necessary in order for the Board to adequately evaluate the proposal. Submission of any of the items specified in Section VII Submission Requirements and Section XI Performance Guarantees of these regulations may also be requested by the Board.

- **Inspection:** In the event of question regarding the authenticity of the materials being stockpiled or applied, the Planning Board reserves the right to have an independent consultant review any or all aspects of the operation at the owner's expense.

Section X Developments Having Regional Impact

All applications shall be reviewed for potential regional impacts. Upon such a finding, the Planning Board shall furnish the Regional Planning Commission(s) and the affected municipalities with copies of the minutes of the meeting at which the determination was made.

The copies shall be sent by certified mail within 72 hours of the meeting. At least 14 days prior to the scheduled public hearing, the Planning Board shall notify by certified mail the Regional Planning Commission(s) and the affected municipalities of the date, time and place of the hearing, and of their right to appear with the status of abutters to offer testimony concerning the proposal.

Refer to NH RSA 35.54-58 for guidelines and impact criteria.

Section XI Performance Guarantee

As a condition of approval, the Planning Board may require the posting of a security in an amount sufficient to defray the costs of construction of streets and public utilities. The amount of the security shall be based on an estimate of costs provided by the applicant; the amount of the security shall also include fees to cover the cost of periodic inspections. At the discretion of the Planning Board, the proposed security shall be reviewed by a licensed engineer. All costs of such review shall be paid by the applicant. The Planning Board may require that a performance bond, the amount to be determined by the Planning Board, in the form of a passbook savings deposit or a bond, be posted by the developer and held by the Town of Walpole until the Town is satisfied that all conditions of the Site Plan approval and any other pertinent Zoning Ordinance(s), Subdivision Regulation(s) and Building Regulation(s) have been met. This bond may be released in part when the project is substantially completed. This security shall be approved as to form and sureties by the Planning Board and the municipal counsel. Where electric lines or other utilities are to be installed by a corporation or public utility, a letter of intent shall be required stating that the work will be done in a reasonable time and without expense to the Town. Each approved plat shall contain a time limit for the completion of all improvements. The performance guarantee may be released in phases as portions of the secured improvement or installations are completed and approved by the Planning Board.

Section XII Revocation of Planning Board Approval

An approved site plan application may be revoked by the Planning Board in whole or in part, under the following circumstances:

- At the request of or by agreement with the applicant;
- when any requirement or condition of approval has been violated;
- when the applicant fails to meet the conditions of approval within one year or within the time frame specified at the time;
- when a year has elapsed without any vesting of right and/or the plan no longer conforms to applicable regulations;
- when the applicant has failed to provide for the continuation of adequate security.
- approval of a site plan is good for one year.

Section XIII Administration and Enforcement

These regulations shall be administered by the Planning Board. The enforcement of these regulations is vested with the Selectboard. The Selectboard shall not issue any building permit for construction that requires Site Plan approval until or unless such planned construction has received Site Plan approval from the Planning Board. In lieu of recording an approved Site Plan Review with the Cheshire County Registry of Deeds, the applicant will receive a "Notice of Site Plan Agreement", a copy will be attached to the site plan documents and kept on file within the Planning Board's records.

Section XIV Waivers

Any portion of these regulations may be waived or modified when in the opinion of the Board, strict conformity would pose an unnecessary hardship to the applicant and such waiver would not be contrary to the spirit and intent of these regulations. Request for waivers must be in writing and submitted with the application.

Section XV Penalties and Fines

Any violation of these regulations shall be subject to a civil fine as provided in 676:16 and 676:17 NH Revised Statutes Annotated, as amended.

Section XVI Validity

If any provision of these regulations shall be held invalid for any reason by a court, such holding shall not invalidate in any manner any other provision contained herein.

Section XVII Amendments

These regulations may be amended by a majority vote of the Planning Board after at least one (1) Public Hearing following the notification procedure outlined in the Walpole Subdivision Regulations Section III, H and I.

Appendix A Site Plan Review Checklist / Waiver Form

APPLICANT NAME:	DATE OFAPPLICATION:

 Submitted
 Waived

 Yes
 No
 Section VII (A) Plat Submission
 Yes
 No

 1. Complete application form properly filled out
 2. Names and addresses of abutters
 3. Names and addresses and seals of persons preparing the plat
 4. Names and addresses of all holders of conservation, preservation, or agricultural preservation restrictions.
 5. Payment to cover filing and notification fees
 5. Payment to cover filing and notification fees
 5. Four paper copies of the Site Plan plat as specified Sec. VII 5.
 7. Letter of authorization from owner if applicant is not owner.
 8. List of wavier request (s)

	nitted			ived
Yes	No		Yes	No
		1. Name of project or identifying title; names & addresses of owners of record; tax map, lot		
		numbers, zoning district(s)		
		2. North arrow, date of plat, scale, name & address of preparer, signature block		
		3. Vicinity sketch scaled to show location of site relating to existing public streets and zoning		
		districts		
		4. Physical features and uses of abutting land within 200 feet of site		
		5. Boundary lines, their source, approx. dimensions & bearings & lot area in acres & square feet		
		6. Shape, size height, locations & use of existing & proposed structures located on the site and		
		those existing within 200 feet of site.		
		7. Location, name & widths of existing & proposed roads and those within 200 feet of site		
		8. Final road profiles, center line stationing & cross sections		
		9. Location of existing & proposed sidewalks & driveways, direction of travel both vehicular &		
		pedestrian		
		10. Identification of accesses, sight distances at accesses, curb cuts & changes to existing		
		streets, driveway permit(s)		
		11. Location, dimensions & total # of parking, loading spaces		
		12. Landscape plan, existing and proposed		
		13. Exterior lighting plan, existing and proposed		
		14. Sign plan, existing and proposed		
		15. Size & location: public service connections- overhead/underground		
		16. Water courses, ponds, standing water, rock ledges, stone walls, foliage lines open space,		
		other man-made or natural features		
		17. Size & location of existing and proposed water mains, sewers, culverts, connections or		
		alternative mean of providing water supply and disposal of sewage &surface drainage		
		18. Location and distance to fire hydrants and/or fire ponds		
		19. Topographic contours, spot elevations		
		20. Soils and wetland(s) delineation		
		21. Location of Perc. Tests & results, outline of septic area		
		22. Location of existing and proposed well with 75 foot radius		
		23. Certification by licensed septic designer that existing system is adequate for proposed use		
		24. Location of existing or proposed deed restrictions, easements or coven.		
		25. Base flood elevations and hazard areas.		
		26. Location of existing or proposed underground fuel storage areas and NH Dept of		
	<u> </u>	Environmental Services permits and approvals		
		27. Location, type and design of buildings, elevation view or photograph showing dimensions		
		and surface treatment.		

Appendix A Site Plan Review Checklist / Waiver Form

A	PPLI	CANT NAME: DATE OFAPPLICATION:		=		
S	ubmit	tted	Waive	d		
Yes	No	Section VII (C) Other Plat Submission Items				
		Storm water Management & Erosion Control Plan				
		2 State subdivision approval for septic design or certification by septic designer that existing				
		system is adequate				
		3. Alteration of Terrain permit from State				
		4. State and/or Town driveway permit(s)				
		5. Reports from Fire Chief, Police Chief, Town Conservation Comm.				
		6. Approval for municipal water/sewer connections				
		7. Deed restrictions and all deeds covering land to be used for public purposes,				
		easements & right of ways, rights of drainage				
		8. Any other State and/or Federal permits as applicable				
		9. Impact analysis study: Demographic, Community Facilities, Environmental, Traffic, Noise,				
		Soils and Wetland Impacts				
		10. Any additional reports or studies required by the Planning Board				
		Costs of additional analysis, reports, studies to be paid by applicant				

Subm	nitted	,	Waived	d
Yes	No	Section X Developments Having Regional Impacts	Yes	No
		1. Is this a development having regional impacts?		

Appendix B Building Design Guidelines

- (A) <u>Purpose and Applicability:</u> In order to "... provide for the harmonious and aesthetically pleasing development of the municipality and its environs..." (NHRSA 674:44, II (b)), these regulations are intended to preserve the distinctive appearance of Walpole and the small-town New England character that has
 - been articulated by the citizens of Walpole in the Vision Statement and Land Use Section of the Master Plan. The Planning Board believes that by implementing these guidelines, and by working collaboratively with developers, the visual and historic character of Walpole will be preserved, property values will be strengthened, and the community will benefit from high-quality building design and construction that is in harmony with the character of our New England town.
- **(B)** It is the Planning Board's intent that these guidelines shall apply to all multi-family developments, non-residential buildings on land zoned for (or granted a special exception or variance for) commercial or industrial use or other developments under this section, as it deems reasonable.
- **(C)** <u>General Guidelines</u>: An application is considered to meet the aesthetic considerations of these guidelines if the Planning Board, in its judgment, determines that the application overall demonstrates reasonable conformity with the purpose above and the general guidelines that follow. Photographic examples of design elements of buildings located in Walpole and elsewhere are offered as guidance to developers.
 - (1) The Planning Board recognizes that every property, every proposal, and every situation is unique. The Planning Board may waive, modify, or soften any of the guidelines herein on rare occasions as it deems appropriate, based upon the individual circumstances of any application.

Appendix B Building Design Guidelines continued

Although, traditional New England style buildings are encouraged, innovative, contemporary, and distinctive designs are possible, provided they reflect the general design principles and context detailed in these guidelines.

The size and configuration of non-residential buildings in Walpole is governed by Site Plan Review and Zoning regulations. Applicants should review these regulations in conjunction with these guidelines.

- (2) It is recognized that many national and regional chain businesses seek to build a limited number of standard designs across the country or region without regard to local conditions. However, the Walpole Planning Board may request modification of that design to ensure its compatibility with our own local community character and for conformance with the purpose of these guidelines. It shall be the obligation of the applicants to develop designs that are compatible with our community character; the Town of Walpole need not waive, ease, or adjust these guidelines to accommodate the template designs of chain stores.
- (3) Buildings should possess an overall character and integrity. They should be articulated to express an architectural identity consistent with the character of Walpole and New England. The buildings should also be handsome and dignified, and significant enough to be worth saving into the future. Architectural details and features should be integral, in proportion, and enhance the overall design of the building.
- (4) The reuse of existing structures that have special architectural, historical, cultural, or contextual value is encouraged.
- (5) Modifications and additions to existing buildings should be consistent with the character of the existing building when the existing building would reasonably be considered to be in general conformance with the goals of these guidelines.

Appendix B Building Design Guidelines

- (D) Design Elements: The purpose of these guidelines is to encourage architecture that draws its inspiration from buildings within Walpole and traditional New England examples similar in style to those illustrated in these guidelines. Building design should reinforce a human-scaled environment through careful consideration of architectural forms, massing, detailing, number and use of materials and color.
- **(E) Roofs**. Particular attention to roof lines is encouraged. Long flat, unbroken roof lines are discouraged and may be broken up with appropriate architectural details (i.e.: cupolas' or dormers). Screening of roof mounted equipment should be done in ways that are consistent with these guidelines.
- **(F) Building materials.** The use of innovative, high-quality building materials is encouraged. Traditional materials or products that simulate natural materials may be used to treat exterior surfaces including roof, walls and exposed concrete masonry units.
- **(G) Windows and Skylights.** Windows and sky lighting help humanize and enhance a buildings overall character. If the use of windows and/or skylights is not practical or will inhibit the optimum intended use of the building, the developer should present alternatives that make the exterior appearance of buildings consistent with the intent of these guidelines.
- **(H) Entrances.** Entrances should be carefully planned to add character to the building. Articulation of the entrance through the use of architectural elements such as porticos, canopies, awnings, sidelights, and surrounds are encouraged.
- (I) Fencing. Fences made of traditional New England materials are encouraged. (i.e. picket, split rail, wrought iron, brick, stone). Chain link security fences may be appropriate in certain cases, but their use is generally discouraged.
- (J) Color. Subtle, neutral colors on larger, plain buildings are consistent with these guidelines. Complementary colors to highlight architectural details are encouraged, as are historic colors. Franchises that use bright or primary colors should present alternative color treatments.
- **(K) Landscaping.** Landscaping adds as much to the character of a property as does the building itself. Trees, shrubs, and other plantings that are native to New England are encouraged. Berms, plantings and similar features can act as natural fencing to screen views of mechanical equipment, trash collection points, outdoor storage, parking lots and roadways.
- **(L) Lighting.** Lighting adds as much to the character of a property as does the building and landscaping surrounding it. Lighting should draw attention to the entrances and other architectural details of the building without disturbing surrounding properties and abutters.

Savings Bank of Walpole North Meadow Plaza, Route 12

- Extensive use of roof line changes, over hands and architectural details
- Neutral colors for main body of building and offsetting trim color.
- Entrance way clearly defined.
- Landscaping in proportion to building and surrounding area
- Ample parking for intended use of building.
- Adequate use of window.



Pinnacleview Equipment Route 12 South

- Simple roof line with architectural detail to soften line.
- Large overhead creates covered walkway and defines building size.
- Entrance way clearly defined.
- Landscaping in proportion to building and intended use.
- Ample parking for intended use of building.
- "Working" area of business shielded by showroom.



Alternate Designs Franchise

• "Bold" franchise look has been modified to meet local guidelines.







Multi-Use Building North Meadow Plaza Rt. 12

- Extensive use of roof line changes, over hands and architectural details.
- Neutral colors for main body of building and offsetting trim color.
- Entrance ways to various occupants clearly defined.
- Ample parking for intended use of building and occupants.
- Neutral materials used as curb stops.
- Potted plants used to enhance overall appearance.



Renovation of Existing Building Westminster Street

- Original roof lines and architectural detail maintained.
- Original brick maintained along with the use of modern materials to preserve balance of the building. Ample off-street parking for intended use of building.
- Shutters and porch overhang enhance appearance of building.







Shopping Center

- Extensive use of roof line changes, over hangs and architectural details.
- Neutral colors for main body of building and offsetting trim color.
- Entrance ways clearly defined.
- Ample parking for intended use of building.
- Adequate use of windows.



Designs That Do Not Meet Guidelines

- Few architectural details or additions to create building character.
- Color use is random among business.
- Landscaping is random.
- Display area blocks essential services.
- Limited use of natural or simulated natural materials.



